

General Certificate of Secondary Education Higher Tier June 2011

Geography (Specification A)

40304H

**Short Course** 

## Insert

Figure 1



Figure 2




Figure 3



Figure 6


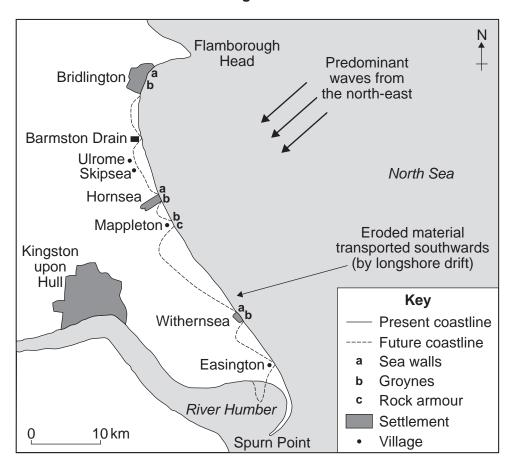


Figure 7






Figure 11



Colour photograph of sprinkler system is not reproduced here due to third-party copyright constraints.

Figure 13



## ACKNOWLEDGEMENT OF COPYRIGHT-HOLDERS AND PUBLISHERS

Permission to reproduce all copyright material has been applied for. In some cases, efforts to contact copyright-holders have been unsuccessful and AQA will be happy to rectify any omissions of acknowledgements in future papers if notified.

Figure 1: Getty Images

Figure 2: A, B & C: Getty Images

D: www.indialine.com

Figure 3: Geog. GCSE, Anna King, Chris Stevens, John Edwards, Catherine Hurst, Susan Mayhew, Jack Mayhew (2006),

Oxford University Press. Photo: John Farmer/Ecoscene

Figure 6: Keith Bartlett

Figure 7: Adapted with the permission of Nelson Thornes Ltd from GeoActive Online, Series 20, Unit 407, Philip Ellis

Figure 9: www.agentsofurbanism.com/wp-content/uploads/2008/04/dongtan-zoning.jpg

Figure 11: Top: greatmirror.com

Bottom: www.indiamart.com

Figure 13: www.responsibletravel.com

Copyright © 2011 AQA and its licensors. All rights reserved.