

General Certificate of Secondary Education Foundation Tier June 2011


Geography (Specification A) 40304F

Short Course

Insert








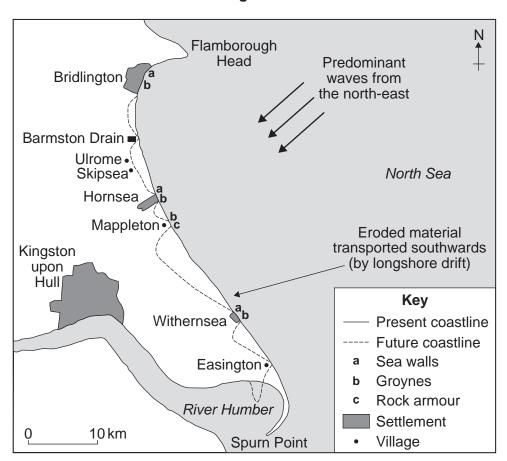


and a start of the

Figure 8



## Figure 9



## Figure 11

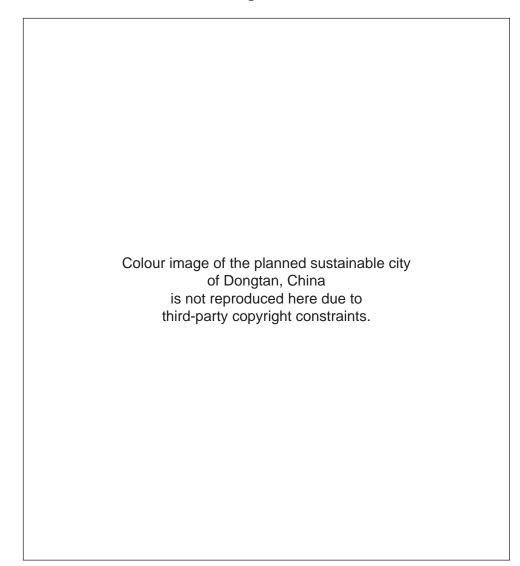




Figure 13



Colour photograph of sprinkler system is not reproduced here due to third-party copyright constraints.





## ACKNOWLEDGEMENT OF COPYRIGHT-HOLDERS AND PUBLISHERS

Permission to reproduce all copyright material has been applied for. In some cases, efforts to contact copyright-holders have been unsuccessful and AQA will be happy to rectify any omissions of acknowledgements in future papers if notified.

- Figure 1: Getty Images
- Figure 3: A, B & C: Getty Images
- D: www.indialine.com
- Figure 4: Geog. GCSE, Anna King, Chris Stevens, John Edwards, Catherine Hurst, Susan Mayhew, Jack Mayhew (2006), Oxford University Press. Photo: John Farmer/Ecoscene
- Figure 8: Keith Bartlett
- Figure 9: Adapted with the permission of Nelson Thornes Ltd from GeoActive Online, Series 20, Unit 407, Philip Ellis
- Figure 11: www.agentsofurbanism.com/wp-content/uploads/2008/04/dongtan-zoning.jpg
- Figure 13: Top: greatmirror.com
- Bottom: www.indiamart.com
- Figure 15: www.responsibletravel.com

Copyright © 2011 AQA and its licensors. All rights reserved.