

General Certificate of Secondary Education Foundation Tier June 2012

Geography (Specification A)

40304F

Short Course

Insert

Page 3 is a perforated sheet showing the key for the OS map extracts.

Detach Page 3 and use when referring to the OS map extracts.

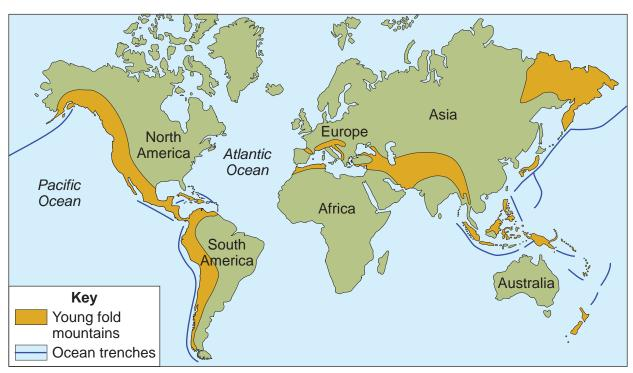
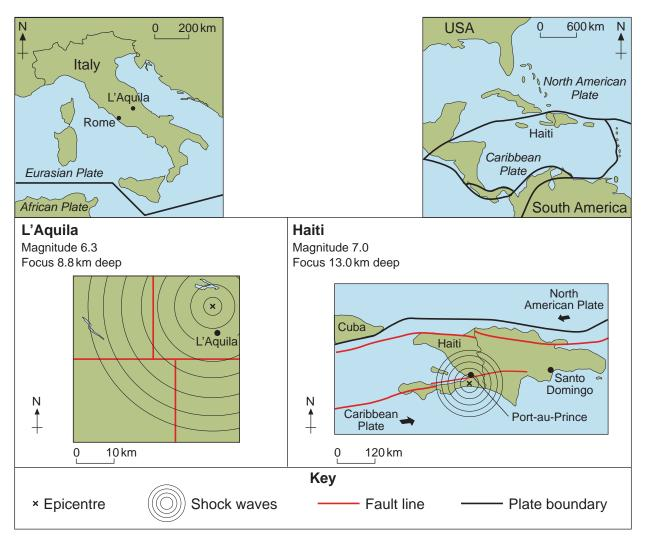


Figure 1

Source: *Understanding GCSE Geography* by A Bowen & J Pallister, Reprinted by permission of Pearson Education Ltd.

Figure 3

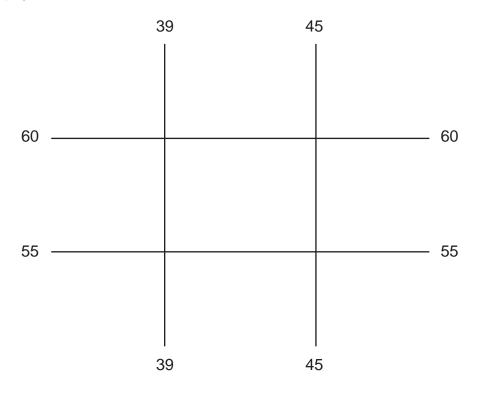


OS Map Extract Key cannot be reproduced here due to third-party copyright constraints.

This page is intentionally blank

Figure 5

We are unable to reproduce the OS map extract of Carlisle here due to third-party copyright constraints.



Extracted from OS Landranger Map 85, Carlisle & Solway Firth (Gretna Green)

Figure 6

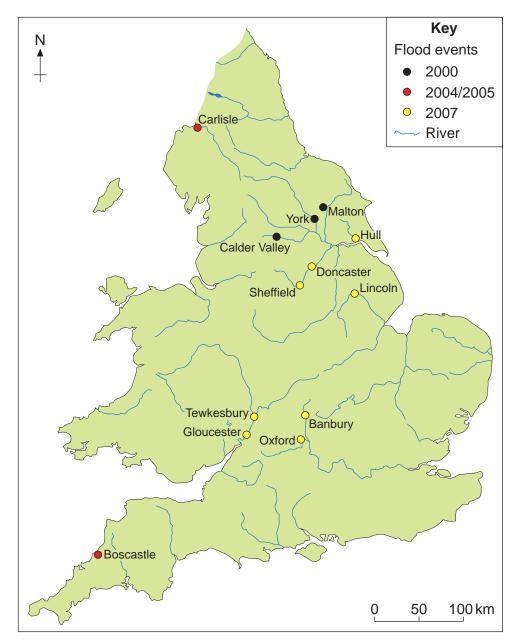
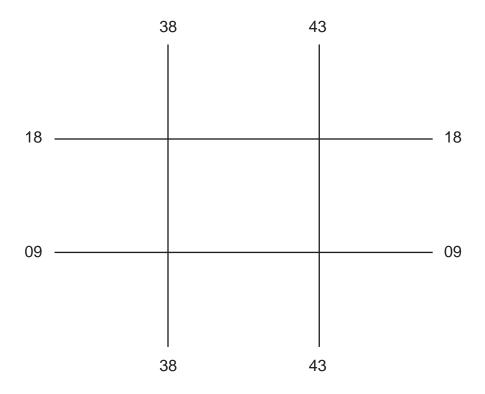


Figure 7

We are unable to reproduce the OS map extract of Spurn Head here due to third-party copyright constraints.



Extracted from OS Landranger Map 107, Kingston upon Hull (Beverley & Driffield)

Figure 8





Figure 10



Figure 13

Figure 13 is not reproduced here due to third-party copyright constraints.

Figure 16a



Figure 16b

Figure 16b is not reproduced here due to third-party copyright constraints.

Figure 16c



There is no source material printed on this page

ACKNOWLEDGEMENT OF COPYRIGHT-HOLDERS AND PUBLISHERS

Permission to reproduce all copyright material has been applied for. In some cases, efforts to contact copyright-holders have been unsuccessful and AQA will be happy to rectify any omissions of acknowledgements in future papers if notified.

- Figure 1: Understanding GCSE Geography by A Bowen & J Pallister. Reprinted by permission of Pearson Education Ltd.
- Figure 3: L'Aquila: © Telegraph Media Group Ltd, 2009
 - Haiti: P.5, The Independent, 14/1/10
- Figure 5: Reproduced by permission of Ordnance Survey on behalf of HMSO. © Crown copyright 2011. All rights reserved. Ordnance Survey Licence number 100041328
- Reproduced by permission of Ordnance Survey on behalf of HMSO. © Crown copyright 2011. All rights reserved. Figure 7: Ordnance Survey Licence number 100041328
- Figure 8: Keith Bartlett
- Figure 10: © N I and M E Rowles
- Figure 13: apassahead.co.uk/images/m62-motorway-e26-j29.jpg
- Figure 16a: www.goway.com
- Figure 16b www.beatthebrochure.com

Figure 16c: © Getty Images/Martin Harvey

Copyright © 2012 AQA and its licensors. All rights reserved.