

General Certificate of Secondary Education Higher Tier June 2012

# Geography (Specification A)

40302H

Unit 2 Human Geography

Insert

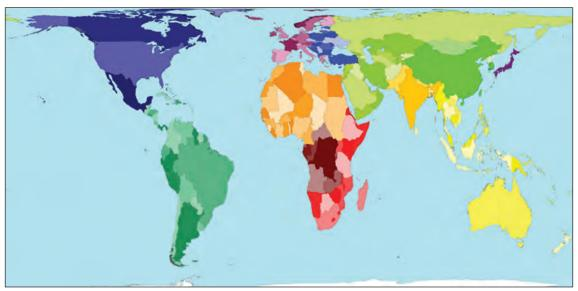


Figure 4a – A traditional map of the world

Figure 4b – A map showing the size of countries in proportion to their annual population growth

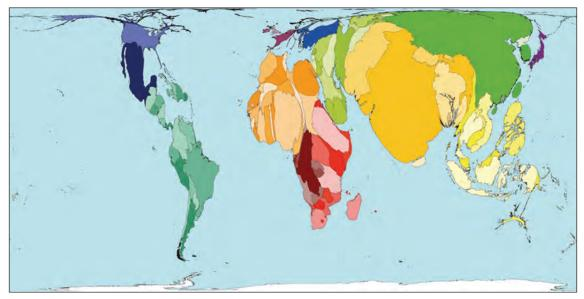



Figure 4c – A map showing the size of countries in proportion to the number of females who are illiterate (cannot read or write)



#### Figure 6

# Key Lagos Built-up area Former capital of Nigeria, the second largest city in 0 5 10 km Africa and the seventh fastest growing city in the world. • Population 16 million (2010), 25 million estimated (2051). • Nowhere more than 5 metres above sea level. City of • No proper sewage system. Lagos Lagos Lagoon • Large area regularly flooded Ν by the sea. • 12% of population use piped water. Atlantic Ocean Carrying water in a squatter settlement



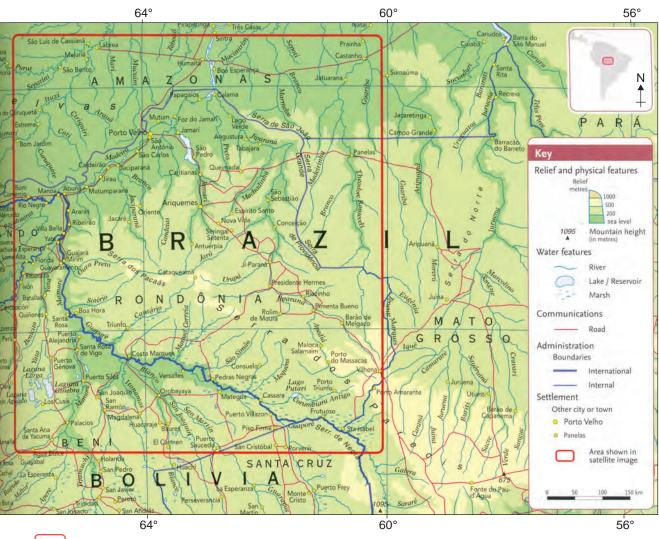


Figure 7b

Key Area shown in satellite image

### Figure 9



The photo of village store is not reproduced here due to third-party copyright constraints.



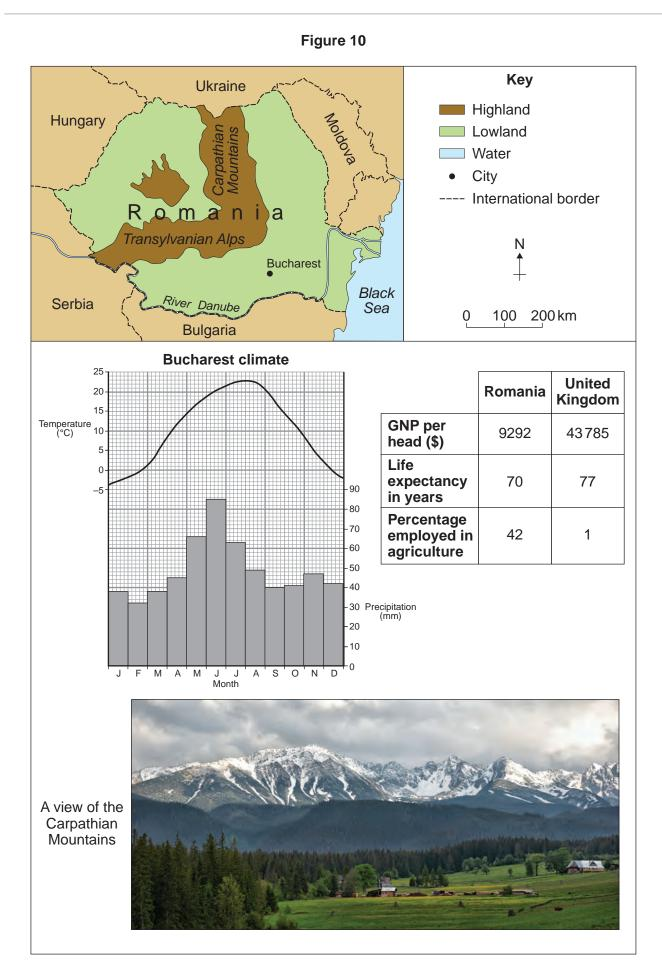






Figure 16b



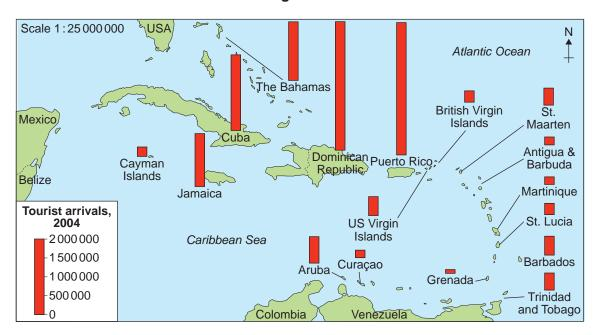


Figure 19

## There is no source material printed on this page

## There is no source material printed on this page

#### There is no source material printed on this page

#### ACKNOWLEDGEMENT OF COPYRIGHT-HOLDERS AND PUBLISHERS

Permission to reproduce all copyright material has been applied for. In some cases, efforts to contact copyright-holders have been unsuccessful and AQA will be happy to rectify any omissions of acknowledgements in future papers if notified.

www.worldmapper.org
Photo: © Getty Images
© NASA
Collins Student World Atlas, Collins, 2005, 0-00-719841-8
Top left: © Lancashire County Council
Top right: Acomb Village Hall
Bottom right: © Peter Facey
Photo: © Getty Images
Archant
Jane Cheema
Collins Student World Atlas, Collins, 2005, 0-00-719841-8

Copyright © 2012 AQA and its licensors. All rights reserved.