

General Certificate of Secondary Education Foundation Tier June 2012

Geography (Specification A)

40302F

Unit 2 Human Geography

# **Insert**

There is no source material printed on this page

Figure 4a – A traditional map of the world

Figure 4b – A map showing the size of countries in proportion to their annual population growth

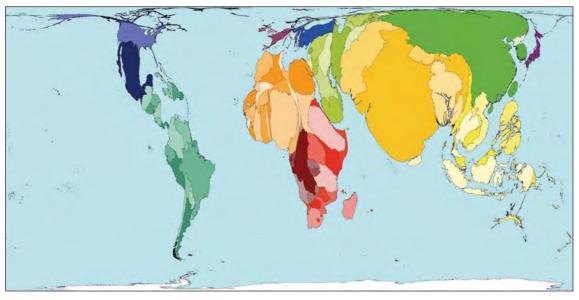


Figure 4c – A map showing the size of countries in proportion to the number of females who are illiterate (cannot read or write)

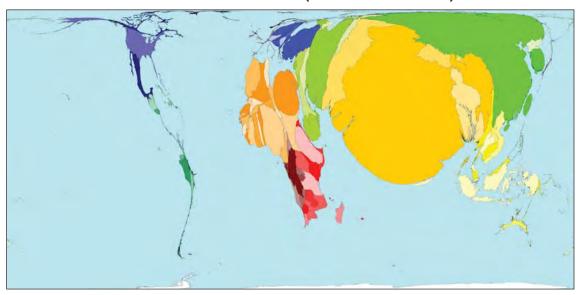


Figure 6

## Lagos

Former capital of Nigeria, the second largest city in Africa and the seventh fastest growing city in the world.

- Population 16 million (2010), 25 million estimated (2051).
- Nowhere more than 5 metres above sea level.
- No proper sewage system.
- Large area regularly flooded by the sea.
- 12% of population use piped water.






Carrying water in a squatter settlement

Figure 7







### Dubai

Dubai is situated in the desert of the Middle East. The city depends on a supply of cheap energy. The amount of energy each person uses is among the highest in the world. Oil is used to turn seawater into fresh water for irrigation. Air conditioning is needed in the hot summer months. The city was designed for cars. Most visitors to the city travel by air from Europe and India.





Figure 8a


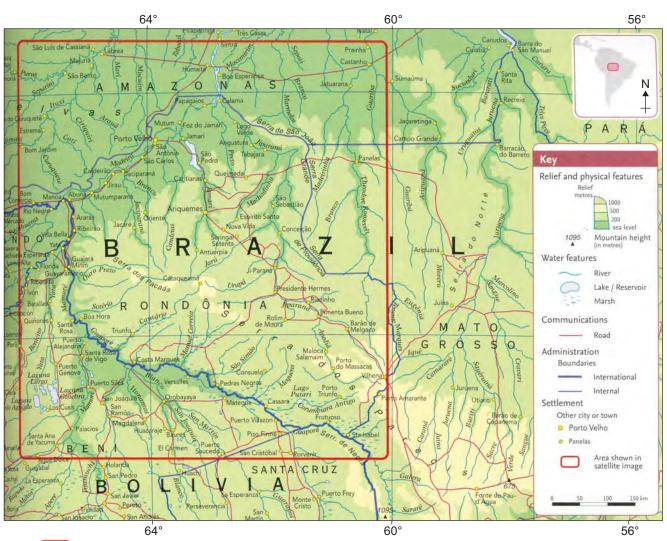


Figure 8b



**Key** Area shown in satellite image

Figure 10





The photo of village store is not reproduced here due to third-party copyright constraints.



Figure 11

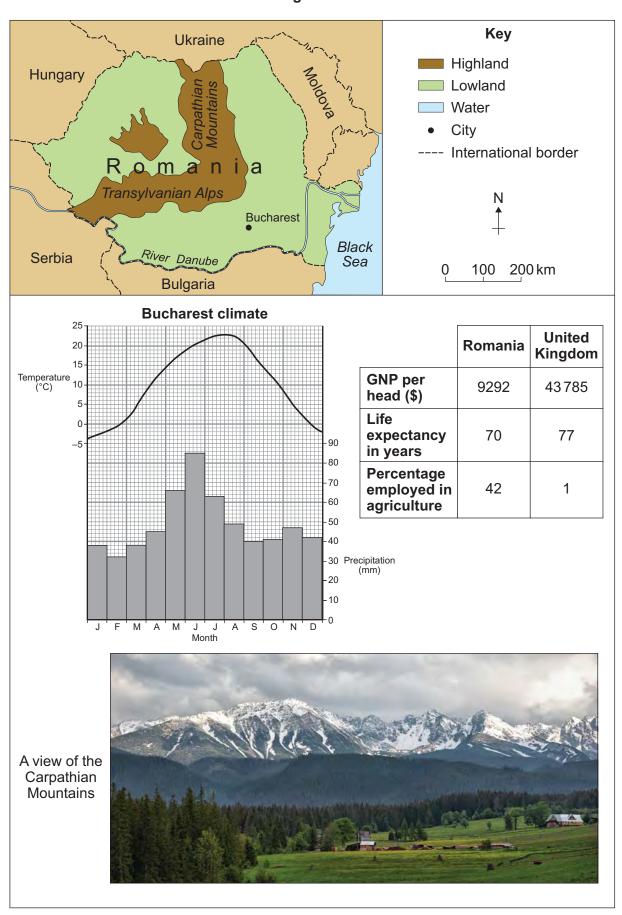


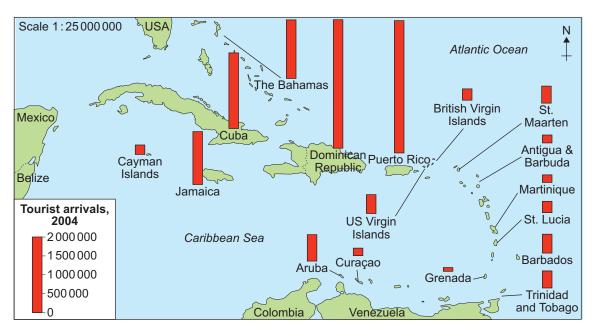
Figure 16a



Figure 16b



Figure 18



### There is no source material printed on this page

#### ACKNOWLEDGEMENT OF COPYRIGHT-HOLDERS AND PUBLISHERS

Permission to reproduce all copyright material has been applied for. In some cases, efforts to contact copyright-holders have been unsuccessful and AQA will be happy to rectify any omissions of acknowledgements in future papers if notified.

Figures 4a 4b & 4c: www.worldmapper.org
Figure 6: Photo: © Getty Images

Figure 7: All photos © Getty Images, except

Bottom right: N I & M E Rowles

Figure 8a: © NASA

Figure 8b: Collins Student World Atlas, Collins, 2005, 0-00-719841-8

Figure 10: Top left: © Lancashire County Council

Top right: Acomb Village Hall Bottom right: © Peter Facey

Figure 11: Photo: © Getty Images

Figure 16a: Archant
Figure 16b: Jane Cheema

Figure 18: Collins Student World Atlas, Collins, 2005, 0-00-719841-8

Copyright © 2012 AQA and its licensors. All rights reserved.